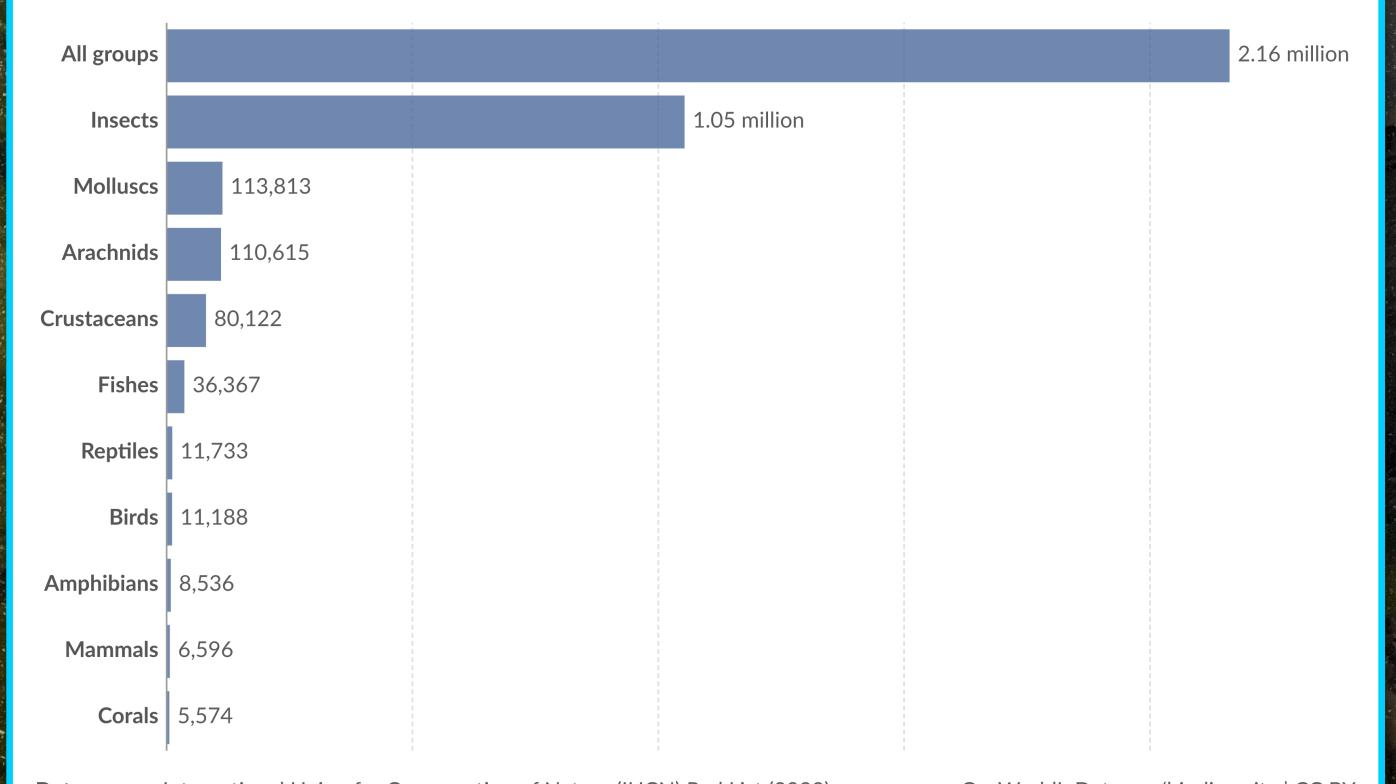


Number of described species

Our World in Data

The number of identified and named species in each taxonomic group¹, as of 2022. Since many species have not yet been described, this is a large underestimate of the total number of species in the world.



Data source: International Union for Conservation of Nature (IUCN) Red List (2022)

OurWorldInData.org/biodiversity | CC BY

"Ark-able" SIDECIES:

1.05M insects (x2)=2.1M110K arachnids (x2)=(220K) 11K Birds (x2) = -22K11K Retiles (x2)=22K8.5K Amphibians (x2)=17K) 6.5K Mammals (x2)=13K

52K larger animals + 2.3M small insects & birds







^{1.} Taxonomic group: A taxonomic group is a category in the scientific classification of living things, based on shared characteristics and genetic similarity. It is arranged in a hierarchical system, with each group being more specific than the one above it, and all groups forming the entire classification of living things



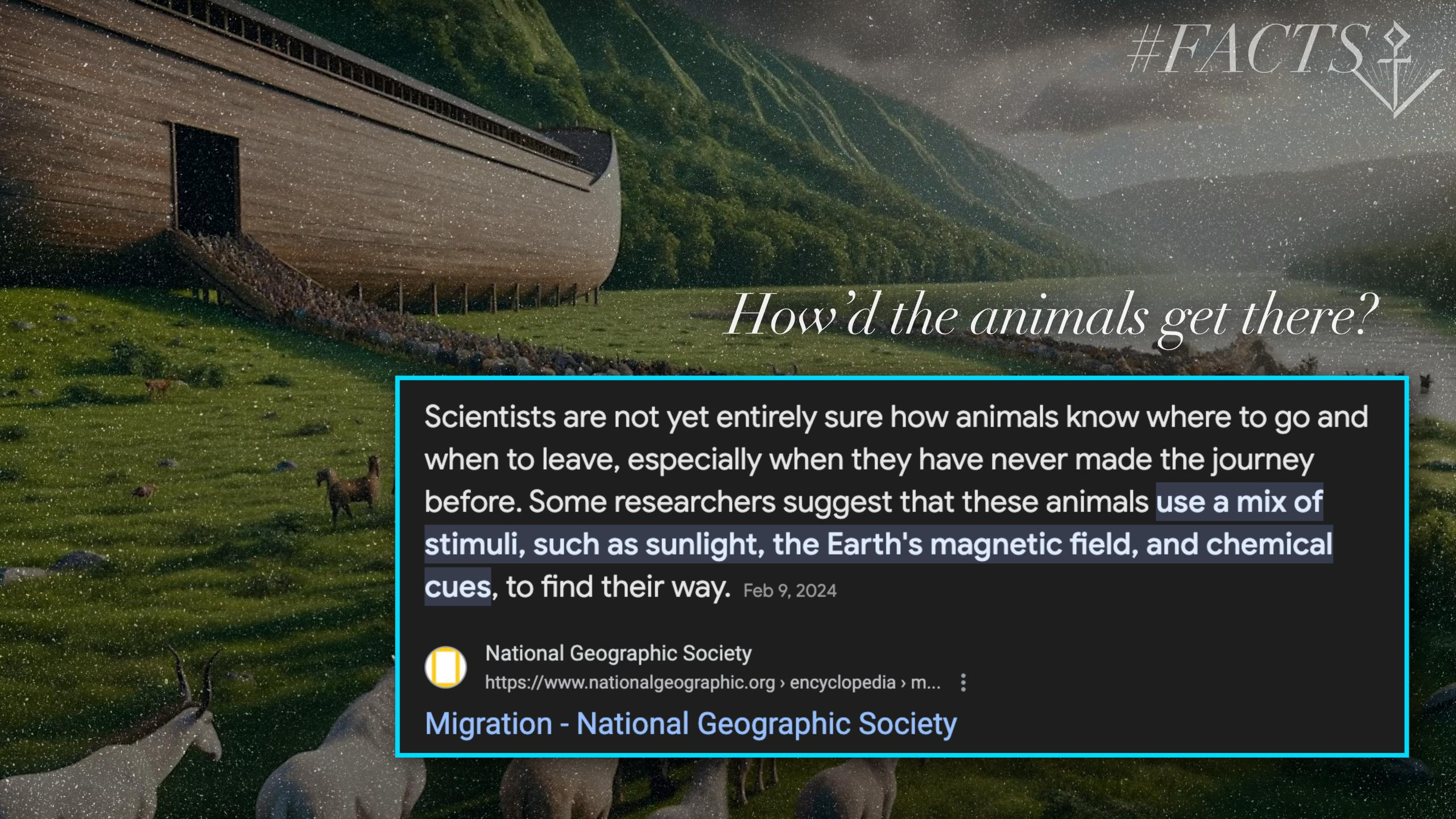








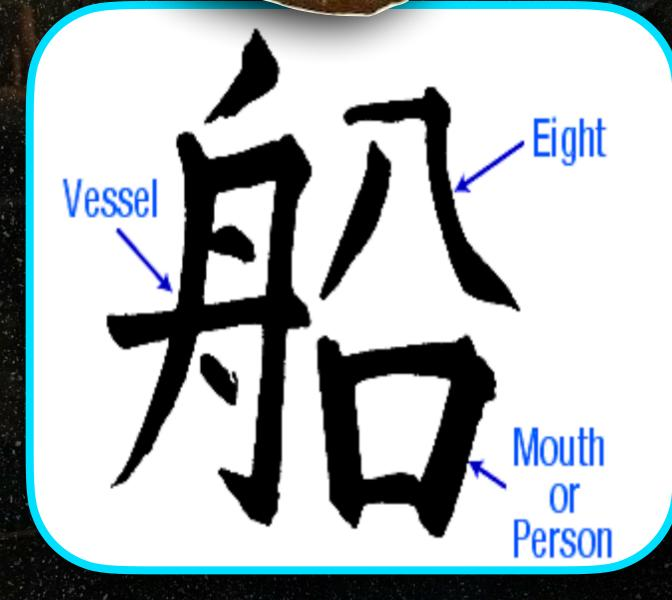




#FACTS

Gilgamesh





The most common of all legends—ever.

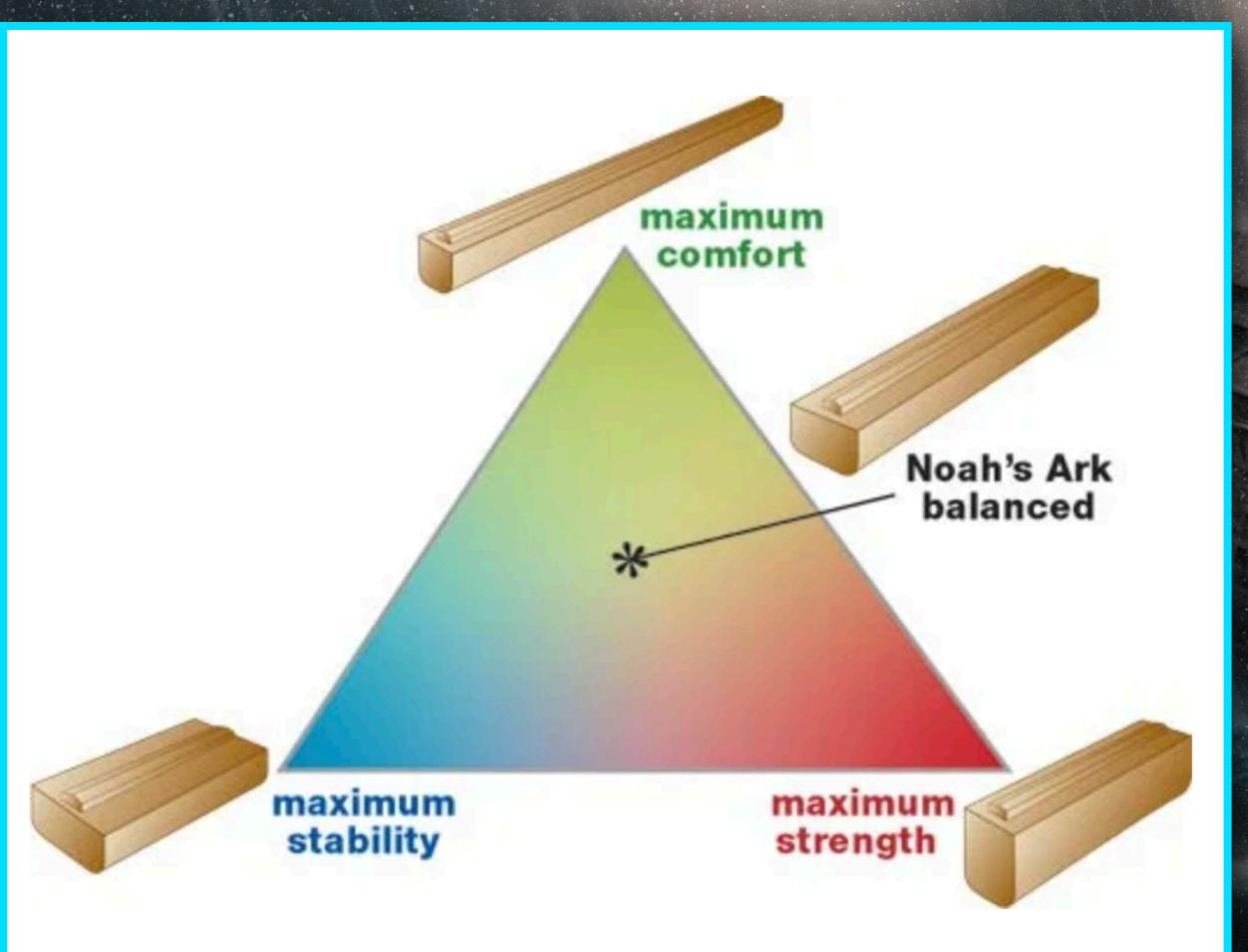
230+ cultural flood

Mouth or Person


#FACTS

Dr. Seon Hong

Ph.D. Applied Mechanics











Each
STRATA is
millions of
years..?



Were the crust of the earth to be leveled with great mountain ranges like the Himalayas and ocean abysses like the Mariana Trench evened out — no land at all would show above the surface of the sea. Earth would be covered by a uniform sheet of water more than 10,000' deep! So overwhelming the ocean seems to be."

Jacques Cousteau

Naval Officer, Oceanographer, Filmmaker, Author

"A cataclysmic global flood with an energy release exceeding the explosion of 10 billion hydrogen bombs best explains the formations of these features with mechanisms that are well understood;"

Dr. Walt Brown

Ph.D.—M.I.T

GRAND CANYON & OTHER CANYONS | CONTINENTAL SHELVES & SLOPES |
MID-OCEANIC RIDGE | OCEAN TRENCHES | SEAMOUNTS | EARTHQUAKES |
MAGNETIC VARATIONS | COAL & OIL FORMATIONS | CHANGING AXIS TILT |
ICE AGE | FROZEN MAMMOTHS | JIGSAW FIT OF THE CONTINENTS | COMETS

MAJOR MOUNTAIN RANGES

STRATA & LAYERED FOSSILS

VOLCANOES/LAVA

